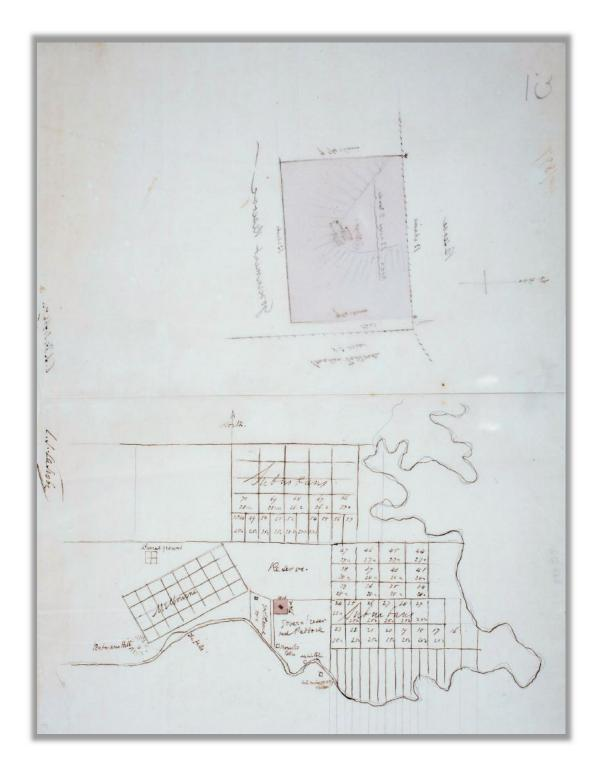

## **Charles Joseph La Trobe – Manuscript Maps**



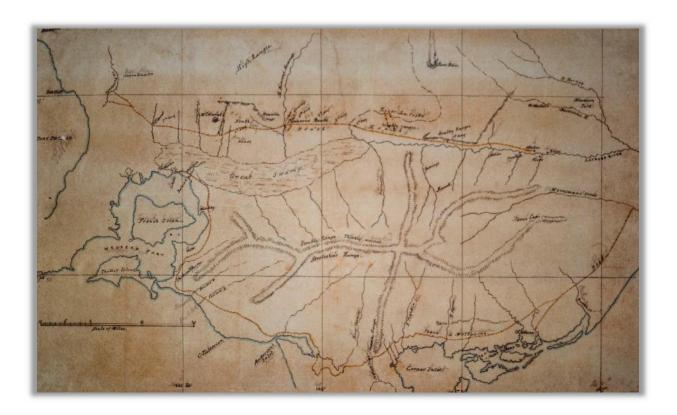
Sketch plan and map showing Melbourne and detail of block of land adjacent to Government reserve, 1840

Dixson Library, State Library of New South Wales, Ca 84/23
Online at https://collection.sl.nsw.gov.au/record/74Vvwp3w66rA



Rough tracing of the features of the coast from the Hopkins to Cape Otway, 1845 Dec.-1846 Apr. Manuscripts Collection, State Library Victoria, MS 10852.

Online at http://handle.slv.vic.gov.au/10381/282977



## Map of Gippsland, 1845-47

Manuscripts Collection, State Library Victoria, H7567.

Accessible online at https://www.latrobesociety.org.au/images/LaTrobeMapOfGippsland.jpg.